RESILIENT EAST

Highlights 2020/21

We are preparing the eastern Adelaide region for the impacts of climate change as we experience more heat, less rainfall, and more extreme weather events.

6,670 trees & 62,430 plants

added to our urban streets, parks and creek corridors



provided to residents through giveaways and vouchers

28%

of total land area

is covered by tree canopy**3m above ground, 2018/19

Resilient East councils have above average canopy cover in comparison to Metropolitan Adelaide



Resilient East councils have discouraged or banned artificial turf on verges

council programs, events or initiatives support greening on private property

Grassroots Grants for community greening and biodiversity projects (Green Adelaide)

245 B-pods


Soakers

785

Street Tree Inlets

54

sites with Permeable Paving

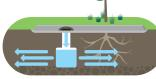


88

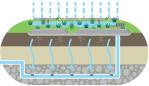
Raingardens

Wetlands





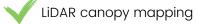






Regional work complete









Creating More Spaces for Trees

268 staff

across 4 councils participated in climate risk governance surveys



Climate Champions



created in April

Posts = 18

Stories / resources added to website

Subscribers to our first e-news sent (April)

Resources created for partners to use and share

resilienteast.com



















